153.58 ACRES MCOOK COUNTY FARM LAND - WEDNESDAY, NOVEMBER 3RD AT 10:30AM -



"We Sell The Earth And Everything On It!" 800.251.3111 | Marion, SD | WiemanAuction.com Wieman Land & Auction Inc., 44628 SD HWY 44, Marion SD 57043



153.58 ACRES MCCOOK COUNTY FARM LAND

We will sell the following land at public auction held at the Wieman Auction Facility located at 44628 SD Hwy 44, Marion SD 57043 on:

WEDNESDAY, NOVEMBER 3, 2021 10:30 AM CST

It is our privilege to offer this excellent tract of mostly tillable land along I-90 just north of Canistota, SD. If you're looking for an investment opportunity or to add acres to your farming operation, don't miss this sale!

LOCATION: Located at the Intersection of 446th Ave and 257th St 4 miles north of Canistota, SD. The property is bordered to the North by Interstate 90.

TRACT 1: +-153.58 Acres

LEGAL: Southwest Quarter except Lot H-1 in Section 2-102-54, McCook County, SD.

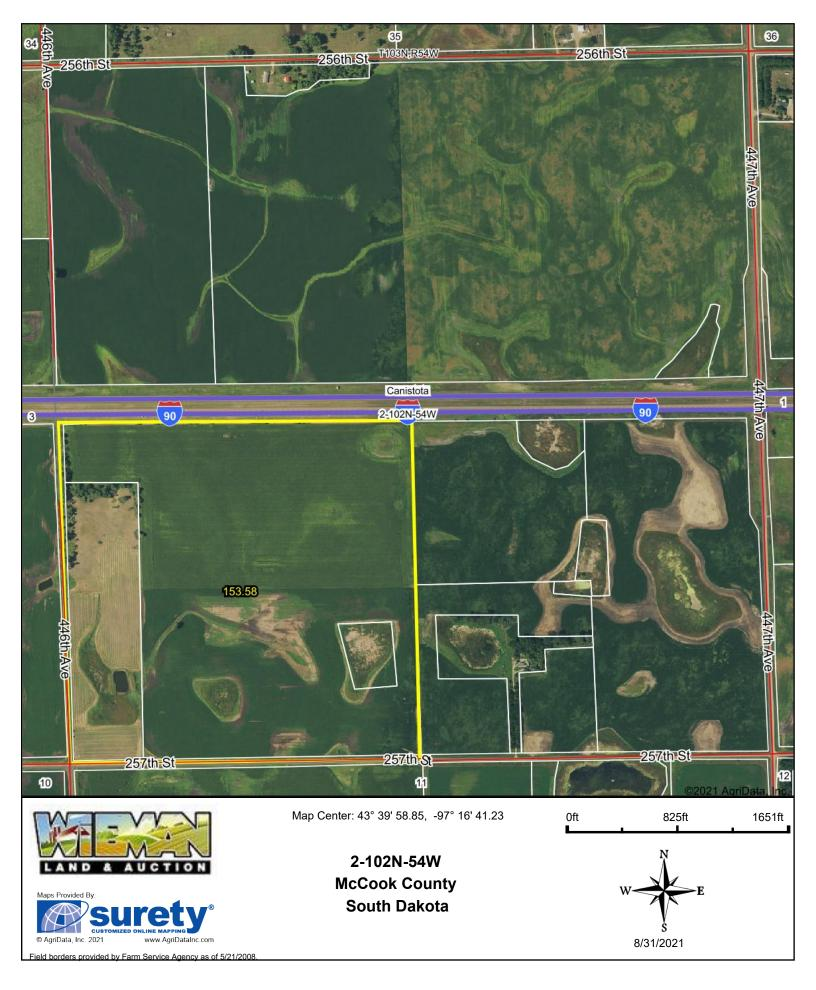
- 124.33 Acres of tillable land with 25.46 acres in grass & old farmstead and the balance in road and interstate right-of-way.
- Weighted average soil productivity rating of 75.4
- Predominant soils include Hand, Hand-Davison, and Hand-Ethan Loams
- New buyer able to farm for the 2022 crop year

TO INSPECT THE PROPERTY: We invite you to inspect the property at your convenience. For drone video footage or buyers packets please visit <u>www.wiemanauction.com</u>. **TERMS:** A 10% non-refundable down payment is due on sale day with the balance on or before December 15, 2021. A Trustee's Deed will be provided with title insurance being provided and the owner's title insurance policy being split 50/50 between buyer and seller. Sellers will pay all 2021 taxes in full. Buyer will be responsible for all 2022 taxes due in 2023. Wieman Land & Auction Co. is representing the seller in this transaction. Sold subject to owners approval. Remember auction to be held at the Wieman Auction Facility Marion, SD.

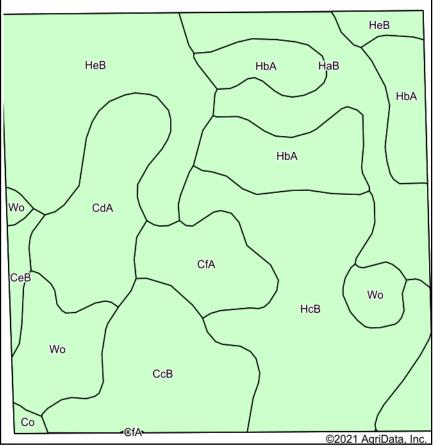
JAMES J. & LINDA L. FETERL JOINT REVOCABLE TRUST, JOYCE FETERL, AND JEAN STIEFVATER ESTATE (DAVID STIEFVATER – P.R.) - OWNERS

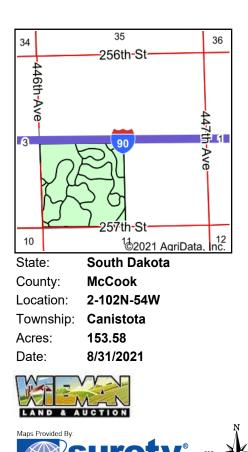
Wieman Land & Auction Co. Brokers & Auctioneers Marion SD 800-251-3111 Unke Law Offices Closing Attorney 605-425-3131

Aerial Map



Soils Map





www.AgriDataInc.com

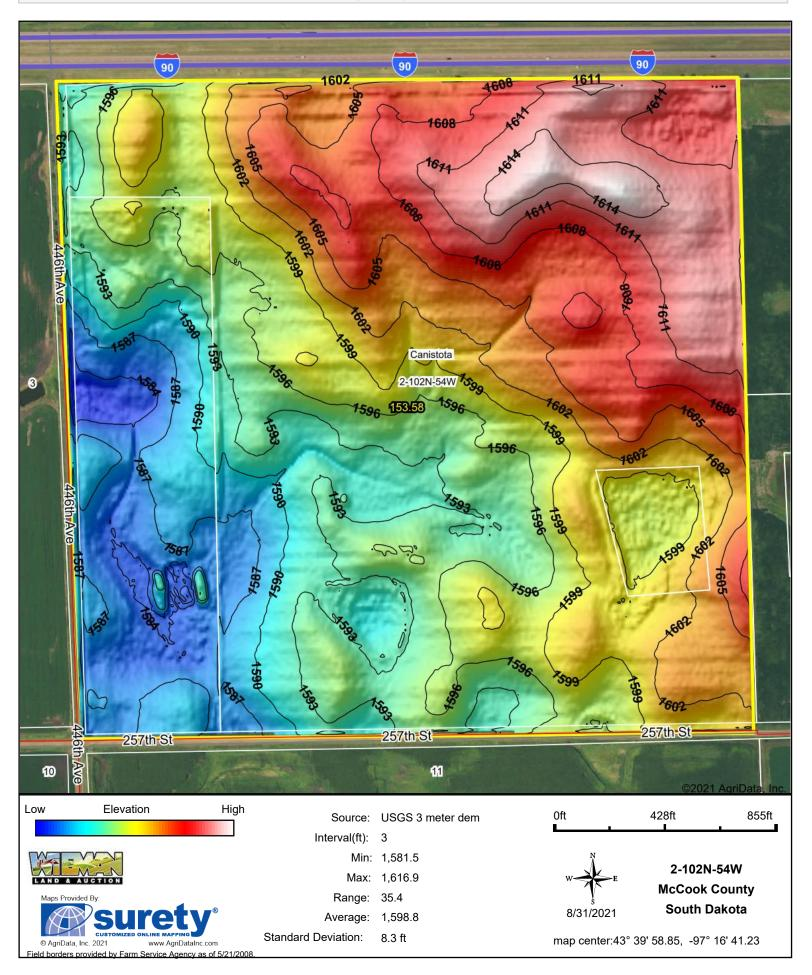
© AgriData, Inc. 2021

Soils data provided by USDA and NRCS.

Area S	ymbol: SD087, Soil Area Version: 22				
Code	Soil Description	Acres	Percent of field	Non-Irr Class *c	Productivity Index
HcB	Hand-Davison loams, 2 to 5 percent slopes	30.44	19.8%	lle	70
HeB	Hand-Ethan loams, 3 to 6 percent slopes	28.18	18.3%	lle	76
HaB	Hand loam, 2 to 6 percent slopes	20.25	13.2%	lle	81
HbA	Hand-Bonilla loams, 0 to 3 percent slopes	19.34	12.6%	llc	85
CcB	Clarno loam, 2 to 6 percent slopes	17.53	11.4%	lle	82
CdA	Clarno-Bonilla loams, 0 to 2 percent slopes	14.92	9.7%	llc	88
Wo	Worthing silty clay loam, 0 to 1 percent slopes	11.68	7.6%	Vw	30
CfA	Clarno-Crossplain-Davison complex, 0 to 2 percent slopes	8.65	5.6%	llc	82
CeB	Clarno-Davison loams, 2 to 5 percent slopes	1.98	1.3%	lle	70
Co	Clarno-Crossplain complex, 0 to 2 percent slopes	0.61	0.4%	llc	82
	•	•	-	Weighted Average	75.2

 $^{\rm \star}{\rm c:}$ Using Capabilities Class Dominant Condition Aggregation Method Soils data provided by USDA and NRCS.

Topography Hillshade

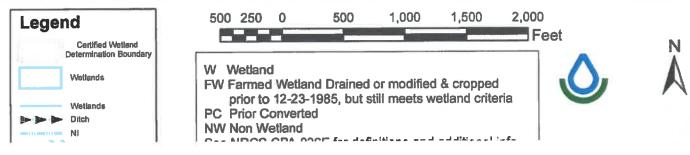


Certified Wetland Determination

Field Office: Salem FO Certified by: C. Wenzlaff Legal Desc. SW 1/4 2-102-54

Agency:	USDA-NRCS
Date:	10/05/2014
Tract:	417





SOUTH DAKOTA

MCCOOK

Form: FSA-156EZ

See Page 2 for non-discriminatory Statements.

Operator Name	:	
Farms Associated with Operator	:	٠
CRP Contract Number(s)	:	None
Recon ID	:	None
Transferred From	:	None
ARCPLC G/I/F Eligibility	:	Eligible

USDA	

United States Department of Agriculture Farm Service Agency

FARM: 296 Prepared : 9/2/21 3:54 PM Crop Year: 2021

Abbreviated 156 Farm Record

te Conservation				Crop Data					0.00
e Conservatio								0.00	0.00
e Conservatio	0.00		120.86	0.00	0.00	0	0.00	0.00	
	n Other Conservatio	Effective	DCP Cropland	Double Crop	ped MPL	E			Iroken From Native Sod
149.79	120.86		120.86	0.00	0.00	0	0.00	0.00	0.00
Farm Land	Cropland		Cropland	WBP	WRP		CRP		Sugarcane
	mar and the	Service Inco	1000000	Tract Lan	and the second se	10-12		1.22	· · · ·
on ID	: None	÷							
er Producers	: None	9							
ners	: JEAN	N STIEFVATE	R, JAMES FETE	RL, JOYCE FE	TERL				
Violations	: None	9							
land Status		-	tland or farmed						
_ Status		L: No agricultu	ral commodity p	lanted on unde	termined fields				
Unit Range Ni									
Si Physical Loc									
cription A Physical Loc		/V 2 102 54 TH DAKOTA/N	ACCOOK						
STATE OF INTERING		N 2 102 54							
ct Number	: 417	an Ar Gua		111000701		51.77		uluy, d	12
			1. A. M 1963	NOI					in na hair
TAL			117.60	NOT	0.00 ES				
ybeans			58.38		0.00		41		
m			59.22		0.00		142		
op Name			Base Acres	CCC-5	05 CRP Reduction Acres		PLC Yield	H	IIP
26 1046A	Million St	a salat	the state of the	DCP Cro	and the second second second			16 Martin	
	JURIN, JUT DIN		1						
	RC Individual			ARC Co			Price L	oss Coverage	
1100.12		C BLAR		Crop Election	1		Pol		
								1	1
0.00	Conservation	Cropland 120.86		0.00	0.00	Election	0.00	O.00	Sod 0.00
State	Other	Effective DC		le Cropped	MPL	Acre	E1A/D	DCP Ag.Rel.	Destant
149.79	Cropland 120.86	120.86	0.00	0.00	0.00	0.00	0.00	Active	Tracts
Farmland	Cropland	DCP Croplar	d WBP	WRP	CRP	GRP	Sugarcane	Farm Status	Number Of
			1	Farm Lar	ad Data		Contractores		Marcala
CPLC G/I/F Eli		: Eligible							
insferred From		: None							
con ID	incer(a)	: None							
P Contract Nu	nber(s)	: None							

SOUTH DAKOTA

MCCOOK

Form: FSA-156EZ



United States Department of Agriculture Farm Service Agency

FARM: 296 Prepared: 9/2/21 3:54 PM Crop Year: 2021

Abbreviated 156 Farm Record

ract 417 Continued			
orn	59.22	0.00	142
oybeans	58.38	0.00	41
OTAL	117.60	0.00	
	NOTE	S	

In accordence with Federal civil rights law and U.S. Department of Agriculture (USDÅ) civil rights regulations and policies, the USDA, its Agencies, offices, and employees, and institutions participating in or administering USDA programs are prohibited from discriminating based on race, color, national origin, religion, sex, gender identity (including gender expression), sexual orientation, disability, age, marital status, lamily/parental status, income derived from a public assistance program, political beliefs, or reprisal or retailation for prior civil rights activity, in any program or activity conducted or funded by USDA (not all bases apply to all programs). Remedies and complaint filing deadlines vary by program or incident.

Persons with disabilities who require alternative means of communication for program information (e.g., Brailie, large print, audiotape, American Sign Language, etc.) should contact the responsible Agency or USDA's TARGET Center at (202) 720-2600 (voice and TTY) or contact USDA through the Federal Relay Service at (800) 877-8339. Additionally, program information may be made available in languages other than English.

To file a program discrimination complaint, complete the USDA Program Discrimination Complaint Form, AD-3027, found online at <u>http://www.ascr.usda.gov/complaint_filing_cust.html</u> and at any USDA office or write a letter addressed to USDA and provide in the letter all of the information requested in the form. To request a copy of the complaint form, call (866) 632-9992. Submit your completed form or letter to USDA by: (1) mail; U.S. Department of Agriculture Office of the Assistant Secretary for Civil Rights 1400 independence Avenue, SW Washington, D.C. 20250-9410; (2) fax: (202) 690-7442; or (3) e-mail; <u>program.intaks@usda.gov</u>. USDA is an equal opportunity provider, employer, and lender.

SCHEDULE B, PART I Requirements

All of the following Requirements must be met

- 1. The Proposed Insured must notify the Company in writing of the name of any party not referred to in this Commitment who will obtain an interest in the Land or who will make a loan on the Land. The Company may then make additional Requirements or Exceptions.
- 2. Pay the agreed amount for the estate or interest to be insured.
- 3. Pay the premiums, fees, and charges for the Policy to the Company.
- 4. Documents satisfactory to the Company that convey the Title or create the Mortgage to be insured, or both, must be properly authorized, executed, delivered, and recorded in the Public Records.
- 5. Requirements may be included as Special Exceptions on SCHEDULE B, PART II.
- 6. Marital status of any Grantor &/or Mortgagor must be stated on the documents to be insured by the policies (Ownership Deed and/or Mortgage). If married, spouses must sign documents.
- 7. Seller/Mortgagor Affidavit and/or Purchaser Affidavit (PROVIDED WITH THIS COMMITMENT) to be executed and returned to McCook County Abstract & Title.
- 8. A current Certificate of Trust for the JAMES J. FETERLAND LINDA L. FETERL JOINT REVOCABLE LIVING TRUST is to be executed and attached to the deed of conveyance for recording.
- 9. Appropriate deeds of conveyance from each owner of record to the "To Be Determined" purchaser are to be executed and recorded.

SCHEDULE B, PART II Exceptions

THIS COMMITMENT DOES NOT REPUBLISH ANY COVENANT, CONDITION, RESTRICTION, OR LIMITATION CONTAINED IN ANY DOCUMENT REFERRED TO IN THIS COMMITMENT TO THE EXTENT THAT THE SPECIFIC COVENANT, CONDITION, RESTRICTION, OR LIMITATION VIOLATES STATE OR FEDERAL LAW BASED ON RACE, COLOR, RELIGION, SEX, SEXUAL ORIENTATION, GENDER IDENTITY, HANDICAP, FAMILIAL STATUS, OR NATIONAL ORIGIN.

The Policy will not insure against loss or damage resulting from the terms and provisions of any lease or easement identified in Schedule A, and will include the following Exceptions unless cleared to the satisfaction of the Company:

- 1. Any defect, lien, encumbrance, adverse claim, or other matter that appears for the first time in the Public Records or is created, attaches, or is disclosed between the Commitment Date and the date on which all of the Schedule B, Part I-Requirements are met.
- 2. General Exceptions:
 - 1. Rights or claim of parties in possession not shown by the public records.*

This page is only a part of a 2016 ALTA® Commitment for Title Insurance issued by . This Commitment is not valid without the Notice; the Commitment to Issue Policy; the Commitment Conditions; Schedule A; Schedule B, Part I-Requirements; and Schedule B, Part II-Exceptions; and a counter-signature by the Company or its issuing agent that may be in electronic form.

Copyright 2006-2016 American Land Title Association. All rights reserved. The use of this Form (or any derivative thereof) is restricted to ALTA licensees and ALTA members in good standing as of the date of use. All other uses are prohibited. Reprinted under license from the American Land Title Association.



(TI-9111.PFD/TI-9111/5)

(Continued)

2. Encroachments, overlaps, boundary line disputes, and any other matters which would be disclosed by an accurate survey and physical inspection of the premises including, but not limited to, insufficient or impaired access or matters contradictory to any survey plat shown by the public records.*

3. Easements, or claims of easements, not shown by the public records.*

4. Any lien, or right to a lien, for services, labor, or material heretofore or hereafter furnished, imposed by law and not shown by the public records. *

5. (a) Unpatented mining claims; (b) reservations or exceptions in patents or in Acts authorizing the issuance thereof; (c) water rights, claims or title to water, whether or not the matters excepted under (a), (b), or (c) are shown by the public records.*

6. Taxes or special assessments which are not shown as existing liens by the records of any taxing authority that levies taxes or assessments on real property or by the public records. Proceedings by a public agency which may result in taxes or assessments, or notices of such proceedings, whether or not shown by the records of such agency or by the public records.*

7. Any service, installation or connection charge for sewer, water or electricity.*

8. Any right, title, or interest in any minerals, mineral rights, or related matters, including but not limited to oil, gas, coal, and other hydrocarbons.*

* Paragraphs 1, 2, 3, 4, 5, 6, 7 and 8 will not appear as printed exceptions on extended coverage policies except as to such parts thereof which may be typed as a Special Exception.

Special Exceptions:

- Any charges for municipal &/or rural services (i.e. water, sewer, correction of nuisance conditions, etc.) are the responsibility of the parties to this transaction. For information regarding the existence of any such bills, contact the appropriate municipal office.
- Accrued taxes and assessments for the year 2021 and subsequent years, not yet due or delinquent. NOTE: 2020 Real Estate Taxes payable in 2021 (Parcel # 10.02.4000 / \$3,644.48) are PAID IN FULL.
- 5. This preliminary & informational "title report / commitment" provides no title insurance. Once a buyer and purchase amount is available, contact our office to update and issue an "official" commitment.
- 6. Rights of tenants in possession under the terms of unrecorded leases.
- 7. The Commitment/Policy does not insure amount of acres of land legally described in Schedule A.
- DAM LOCATION NOTICE executed by Charles Hoffman -to- Water Resources Commission of the State of South Dakota; dated September 6, 1967; FILED September 6, 1967 at 1:40 P.M., and recorded in Book 1 of Dam Locations, Page 837. (SEE ATTACHED COPY.)
- VESTED DRAINAGE RIGHT executed by Elizabeth J. Feterl and Donald Feterl -to-The Public; dated June 26, 1992;
 FILED June 26, 1992 at 10:52 A.M., and recorded in Book 159 of Deeds, Pages 475-476. (SEE ATTACHED COPY.)
- 10. Statutory Easement for highway along the section line (or lines) bounding (or within) the land herein described.

This page is only a part of a 2016 ALTA® Commitment for Title Insurance issued by . This Commitment is not valid without the Notice; the Commitment to Issue Policy; the Commitment Conditions; Schedule A; Schedule B, Part I-Requirements; and Schedule B, Part II-Exceptions; and a counter-signature by the Company or its issuing agent that may be in electronic form.



(TI-9111.PFD/TI-9111/5)

Copyright 2006-2016 American Land Title Association. All rights reserved. The use of this Form (or any derivative thereof) is restricted to ALTA licensees and ALTA members in good standing as of the date of use. All other uses are prohibited. Reprinted under license from the American Land Title Association.







153.58 ACRES McCOOK COUNTY FARM LAND

Googl

WEDNESDAY, NOVEMBER 3RD AT 10:30AM

Auction held at the Wieman Auction Facility located at 44628 SD Hwy 44, Marion, SD 57043

> TERMS: A 10% non-refundable down payment is due on sale day with the balance on or before December 15, 2021. A Trustee's Deed will be provided with title insurance being provided and the owner's title insurance policy being split 50/50 between buyer and seller. Sellers will pay all 2021 taxes in full. Buyer will be responsible for all 2022 taxes due in 2023. Wieman Land & Auction Co. is representing the seller in this transaction. Sold subject to owners approval. Remember auction to be held at the Wieman Auction Facility Marion, SD.

> > 87

D

A U C T

"We Sell The Earth And Everything On It!" 800.251.3111 | Marion, SD | WiemanAuction.com Wieman Land & Auction Inc., 44628 SD HWY 44, Marion SD 57043